



11th Session (online) of the ICG/PTWS Regional Working Group on Tsunami Warning and Mitigation System in the South China Sea Region (ICG/PTWS WG-SCS), Guangzhou, China, 25–27 September 2023

Report on the South China Sea Tsunami Advisory Center (SCSTAC)

Zhiguo Xu

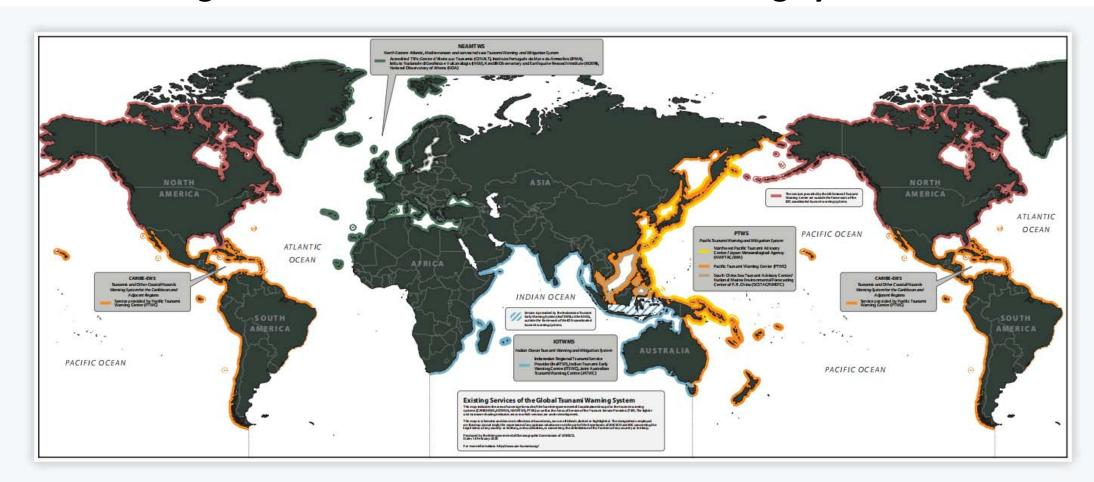
South China Sea Tsunami Advisory Center, UNESCO/IOC

Outline

- 1. SCS Tsunami Warning and Mitigation System
- 2. Operation of SCSTAC
- 3. Communication Test and Exercise
- 4. Other Activities
- 5. Further Plans

1. SCS Tsunami Warning and Mitigation System

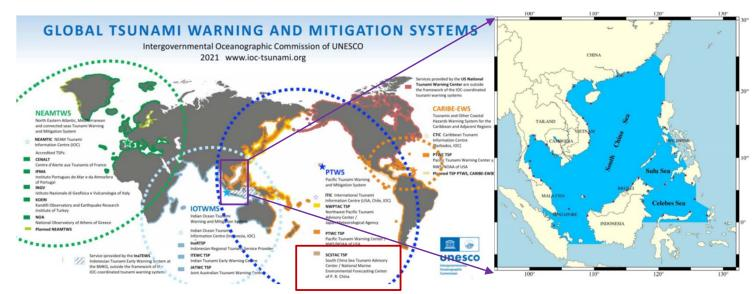
1.1 Existing Services of the Global Tsunami Warning System



Produced by the Intergovernmental Oceanographic Commission of UNESCO (update Feb 2020).

1. SCS Tsunami Warning and Mitigation System

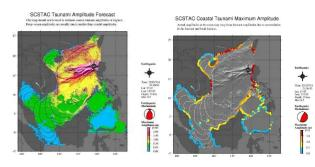
1.2 UNESCO'S IOC SCSTAC



The Area of Service (AoS) for the SCSTAC specified by ICG/PTWS embraces all coasts of the South China Sea, and the adjacent Sulu Sea and Celebes Sea, separated by Palawan and Sulu Archipelago from north to south respectively. Nine Member States of the SCS region include Brunei, Cambodia, China, Indonesia, Malaysia, Philippines, Singapore, Thailand, and Vietnam (in alphabetic order).

Tsunami Advisory Products

- Text messages
- Graphical Products














The South China Sea Tsunami Advisory Center (http://scstac.oceanguide.org.cn) has been in full operation since November 5th, 2019.

1.SCS Tsunami Warning and Mitigation System

1.2 Standard Operating Procedures for SCSTAC

Magnitude(M w)	Tsunami Potential Description
$6.0 \le M_{\rm w} \le 7.0$	There is no tsunami threat from this earthquake
7.1 ≤ M _w ≤ 7.5	Possibility of a destructive local tsunami confined to 100-300 km of the epicenter
M _w ≥7.6	Possibility of a destructive basin-wide tsunami

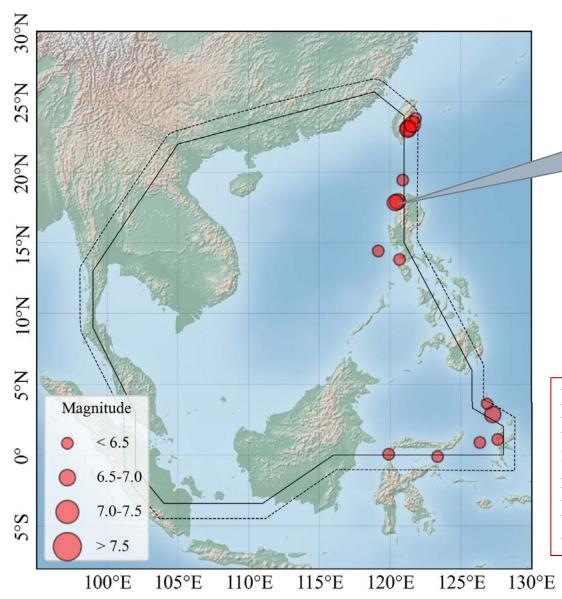
Bul	letin type	Criteria	Content	Timeline		
Tsunami Information	Only one bulletin	Mag. of 6.0-6.4; or on land; or depth≥100km	EQ parameters and statement of 'No tsunami threat'	8-10 min		
	Only one bulletin unless minor waves observed and should be reported	Mag. of 6.5-7.0	EQ parameters and statement of 'No tsunami threat'	8-10 min		
	Bulletin with quantitative forecast		EQ parameters and quantitative forecasts on threat level and Estimated Time of Arrival (ETA)	8-15 min		
Tsunami Threat Message	Supplementary with observations	7.1 and above	EQ parameters, quantitative forecast and tidal gauge observations	If revision on EQ & tsunami forecasts, or observation available		
	Final bulletin		Statement of 'No tsunami confirmed or threat passed'	hazardous waves has passed or no significant tsunami observations		

2.1 Issued Tsunami Bulletins (Oct. 2021- Aug. 2023)

No	Mag	Origin Time (UTC)	Depth (km)	Lon (°)	Lat (°)	Location	Message
110	Mag	3.1g., 1.11.3 (3.13)	Bopar (tarr)	2011 ()	()	Location	Moodago
1	6.4	2023-09-12 11:03:00	10	120.89°E	19.46°N	PHILIPPINE ISLANDS REGION	Detail
2	6.1	2023-09-11 12:51:00	157	127.57°E	1.09°N	HALMAHERA, INDONESIA	Detail
3	6.1	2023-09-09 14:43:00	15	119.87°E	0.05°N	MINAHASSA PENINSULA, SULAWESI	Detail
4	6.3	2023-06-15 02:19:00	119	120.68°E	13.82°N	MINDORO, PHILIPPINES	Detail
5	7.0	2023-01-18 06:06:00	60.0	127.22°E	2.85°N	NORTHERN MOLUCCA SEA	Detail
6	6.2	2023-01-18 00:34:00	140.0	123.32°E	0.10°S	MINAHASSA PENINSULA, SULAWESI	Detail
7	6.1	2022-12-15 04:03:00	10.0	121.78°E	23.82°N	TAIWAN	Detail
8	6.6	2022-10-25 14:59:00	15.0	120.52°E	17.93°N	LUZON, PHILIPPINES	Detail
9	6.9	2022-09-18 06:44:00	10.0	121.30°E	23.15°N	TAIWAN	Detail
10	6.6	2022-09-17 13:41:00	10.0	121.25°E	23.06°N	TAIWAN	Detail
11	7.0	2022-07-27 00:43:00	15.0	120.37°E	17.85°N	LUZON, PHILIPPINES	Detail
12	6.7	2022-03-22 17:41:00	15.0	121.57°E	23.43°N	TAIWAN	Detail
13	6.2	2022-03-13 21:05:00	10.0	119.15°E	14.42°N	LUZON, PHILIPPINES	Detail
14	6.0	2022-01-22 02:26:00	70.0	126.84°E	3.63°N	TALAUD ISLANDS, INDONESIA	Detail
15	6.0	2021-10-11 12:34:00	15.0	126.33°E	0.88°N	NORTHERN MOLUCCA SEA	Detail

Issued for 15 events, an earthquake (M7.0) that occurred in Luzon, Philippines generated small tsunami.

2.1 Issued Tsunami Bulletins (Oct. 2021- Aug. 2023)



The Luzon shallow earthquake (M7.0) generated a small tsunami with maximum wave height 8cm.

Most earthquakes are located in the northwestern Philippines and eastern Taiwan region, as well as in southeastern Indonesia. The maximum magnitude is up to 7.0, they are the northern Molucca Sea earthquake and the Luzon earthquake, respectively.

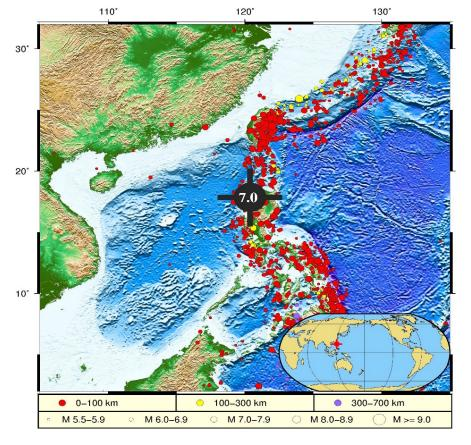
2.2 The Luzon, Philippine earthquake generated a local tsunami

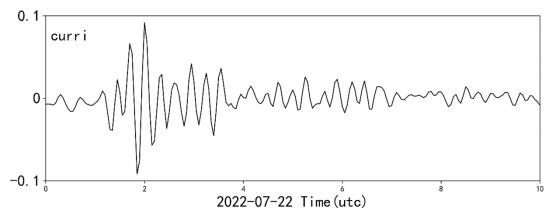
Original Time: 2022-07-27 00:43 (UTC)

Epicenter: 17.85 N,120.37 E

Depth: 15km

Location: LUZON, PHILIPPINES





Tsunami waves recorded in Currimao tide gauge

- ➤ The earthquake occured on 00:43(UTC) 27 July;
- ➤ Tsunami waves are observed about 35min after the earthquake;
- > The earthquake caused a local tsunami.

Timeline of the M7.0 Luzon event

(UTC Time)



00:43 EQ Occured

00:45 EQ Preliminary Parameters

00:47 SCSTAC **Issued 1st** Tsunami Message(M_{WP} =6.8)

00:55 SCSTAC W-phase solution

01:18 The tsunami arrived at Currimao tide gauge

02:00 Currimao tide gauge recorded the maximum tsunami height (8cm)

02:47 SCSTAC **Issued 2st(Final)** Tsunami Message(*M* Revised to 7.0)



Tsunami simulation

SCS Deep-Ocean Tsunami Amplitude Forecast

This map should not be used to estimate coastal tsunami amplitudes or impacts. Deep-ocean amplitudes are usually much smaller than coastal amplitudes.

25° Earthquake 20° -Time: 2022/07/27 Lat: 17.85 Lon: 120.37 15° Depth: 15 km Mw: 7.0 Earthquake Mechanism: Maximum Amplitude (m) 105° 110° 115° 120° 125° 100°

00:43:16

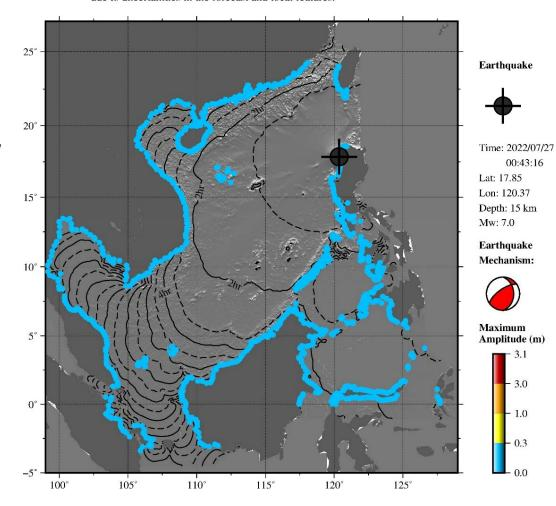
- 2.00

- 1.00 -0.30

-0.050.01 0.00

SCS Coastal Tsunami Amplitude Forecast

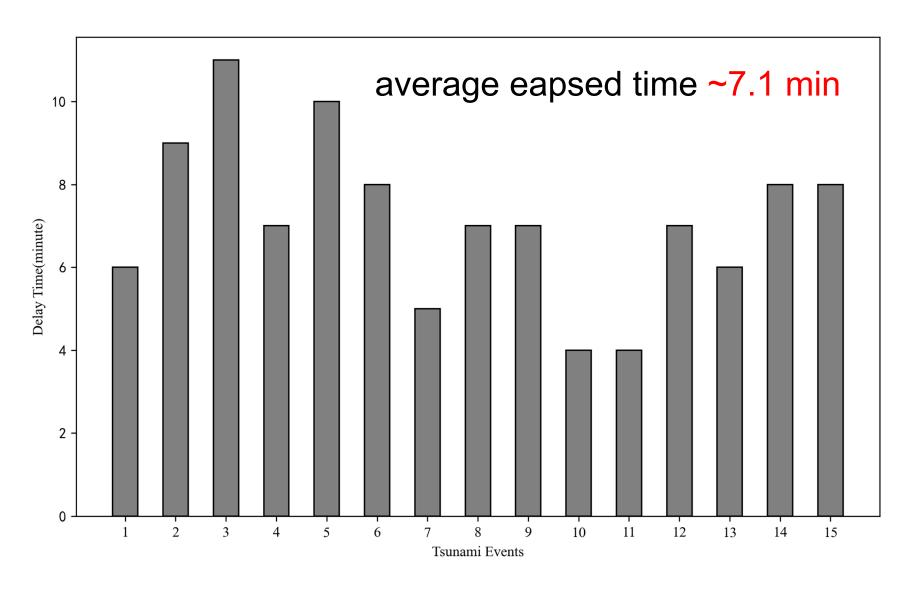
Actual amplitudes at the coast may vary from forecast amplitudes due to uncertainties in the forecast and local features.

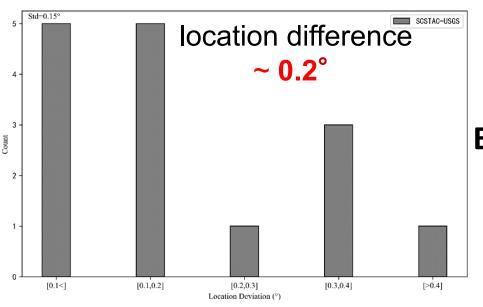


2.3 Evaluation of SCSTAC Key Performance Indicators for full Operation

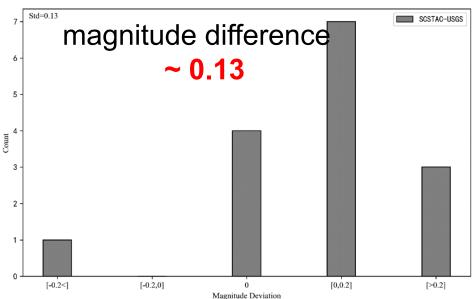
Key Performance Indicators	Target values
Elapsed time from earthquake to issuance of initial tsunami products with preliminary earthquake parameters	Within 8-15 min
Probability of detection of earthquakes with Mw>=6.0	100%
Accuracy of preliminary earthquake parameters on hypocenter location/magnitude/depth	0.3° /0.2/30km
Accuracy of the Estimated Time of Arrival (ETA) and amplitudes of the tsunamis actually is triggered	Within 10% of travel time
Percentage of Member States that receive products issued by SCSTAC	100%
Percentage of time the SCSTAC is operating and able to respond to a tsunami event	100%
Regular communication tests	4 times per year

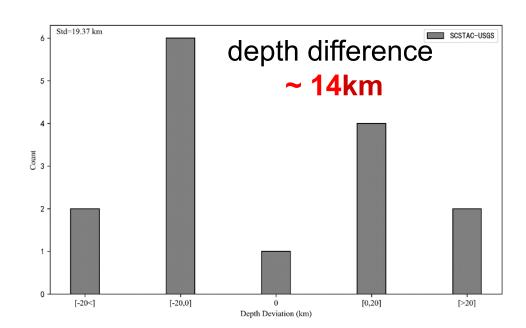
Elapsed time from earthquake to issuance of initial tsunami products





Epicentral location/magnitude /depth contrasting with USGS final PDE





Key Performance Indicators	Target values	Evaluation Result	Yes/No
Elapsed time from earthquake to issuance of initial tsunami products with preliminary earthquake parameters	Within 8-15 min	average elapsed time ~7.1 min	Yes
Probability of detection of earthquakes with Mw>=6.0	100%	15 events with Mw>=6.0, 100%	Yes
Accuracy of preliminary earthquake parameters on hypocenter location/magnitude/depth	0.3° /0.2/30km	The difference for location/magnitude /depth contrasting with USGS 0.2° /0.13/14km	Yes
Accuracy of the Estimated Time of Arrival (ETA) and amplitudes of the tsunamis actually is triggered	Within 10% of travel time	No M≥7.1 earthquakes occurred in AoS of SCSTAC	-
Percentage of Member States that receive products issued by SCSTAC	100%	GTS/Fax/email/website 100%	Yes
Percentage of time the SCSTAC is operating and able to respond to a tsunami event	100%	24 hours × 365 days; two watch standers,100%	Yes
Regular communication tests	4 times per year	each quater	Yes

All results meet the key performance indictors

3. SCSTAC Communications Tests and Exercise

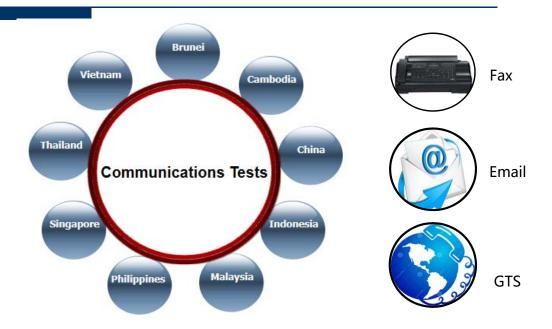
3.1 Communications tests

SCSTAC has conducted 6
 communications tests since Sep. 2021



Thanks to the coordination of the secretariat and the Member States.

In order to simplicy communication testing workflow and fix the testing time, **Suggest** starting at the first working day of each quarter.



SCSTAC COMMUNICATIONS TEST

ISSUED BY SOUTH CHINA SEA TSUNAMI ADVISORY CENTER (SCSTAC)

ISSUED AT 0600Z 28 MAY 2021

THIS IS A TEST BULLETIN

THIS IS A TEST TO VERIFY COMMUNICATION LINKS AND DETERMINE

TRANSMISSION TIMES INVOLVED IN THE DISSEMINATION OF OPERATIONAL

TSUNAMI ADVICE PRODUCTS FROM THE SOUTH CHINA SEA TSUNAMI ADVISORY

CENTER TO DESIGNATED 24-HOUR TSUNAMI WARNING FOCAL POINTS OF THE SOUTH

CHINA SEA TSUNAMI WARNING SYSTEM.

RECIPIENTS ARE REQUESTED TO PLEASE RESPOND BACK TO THE SOUTH CHINA SEA TSUNAMI ADVISORY CENTER.

PLEASE RESPOND VIA ONE OF THE FOLLOWING MEANS

*TEL:+86-10-62104561

*EMAIL:TSU@NMEFC.CN

*FAX:+86-10-62173638

THANK YOU FOR YOUR PARTICIPATION IN THIS COMMUNICATION TEST

3. SCSTAC Communications Tests and Drills

Communication test feedback

2021.09-2023.08

Country	202109			202202			202205			202209		202304			202308			
Country	GTS	EMAIL	FAX	GTS	EMAIL	FAX	GTS	EMAIL	FAX									
Malaysia	0:05	0:02	F	0:00	0:06	0:03	0:00	0:00	F	0:00	0:00	F	0:00	0:00	F	0:00	0:06	0:00
Thailand	F	0:03	0:01	F	0:01	0:11	F	0:06	F	F	0:00	0:07	F	0:07	F	F	0:03	F
Vietnam	F	F	F	F	0:00	F	F	F	F	F	0:00	F	F	F	F	F	F	F
Brunei	F	F	F	0:01	0:00	0:03	0:00	0:00	0:00	0:05	0:00	F	0:00	0:00	0:00	0:00	0:06	F
Singapore	0:08.	0:00	0:00	0:00	0:00	0:00	0:00	0:00	0:02	F	00:00	F	0:00	0:00	0:01	0:00	0:00	0:01
Cambodia	F	F	F	F	F	F	F	F	F	F	F	F	F	F	F	F	F	F
Philipines	.F	0:00	0:00	0:01	0:00	0:00	0:01	0:00	F	F	F	F	0:09	0:00	F	F	0:02	F
Indonesia	F	F	F	0:02	0:00	F	0:01	0:00	F	F	F	F	F	F	F	F	F	F
HongKong, China	0:01.	0:02	0:03	0:02	0:01	0:01	0:04	0:00	F	0:01	0:01	0:10	0:01	0:00	0:01	0:01	0:07	0:08
Japan	.0:00	0:00	0:03	F	F	F	F	F	F	F	F	F	0:00	F	0:02	0:00	F	0:02
USA	F	F	F	.0:00	0:00	0:03	F	0:00	F	F	F	F	F	0:00	F	F	F	F

F: Failed to response. N: Don't attend Communication Tests.

Suggesting regularly updating the receive information contact list

3. SCSTAC Communications Tests and Exercise

3.2 Exercise Pacific Wave 2022



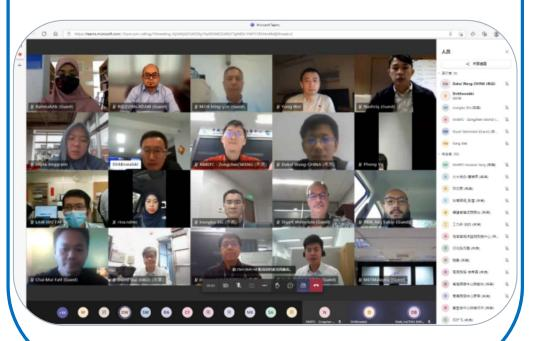
The aim of the PacWave22 is to test PTWS tsunami service provider arrangements, and country preparedness arrangements and operational procedures to respond and recover from a destructive tsunami.

The SCS Tsunami Warning and Communications
Exercise was conducted on 13
October 2022.



4.1 Regional Training and Workshop

Training for seismic and tsunami warning operators on strengthening standard operating procedures for seismic data and tsunami warning in the South China Sea region, 9-10 December 2021, Online.



First NMEFC-BMKG Workshop on Non-seismic Tsunamis and Complex Tsunamis, 14 July 2022, [Online].



4.1 Regional Training and Workshop

2022 International Symposium on Applied Technologies for Earthquake and Tsunami Monitoring, Early Warning and Disaster Mitigation in the South China Sea Region, 20th December 2022, Online.




Face to face communications between SCSTAC and Hong Kong Observatory, 6-18 February 2023. Topic not limited to operation workflow, earthquake detection, tsunami modelling, product making, experience and skills.



4.2 Short-Term visits of International Staff in 2023

SCSTAC continues International Secondment Programme with full funding by hosting 4 experts from SCS-WG Member States from October to December 2023 for a two-month period.

- Ms. Nadira Binti Janius (MMD)
- Mr. Muhammad Hafizh Ghifari (BMKG)
- Mr. Fakhry Dwi Sulistio (BMKG)
- Mr. TomCarlo E.Simborio (PHIVOLCS)



the major activities will be involved in are:

- ✓ Receive training on the earthquake location and focal mechanism inversion and tsunamiscenario database, forecast model and decision support system of the SCSTAC;
- ✓ Serve as a watch-stander once every week with shift time of 12 hours;
- ✓ Conduct communication and coordination among WG-SCS Member States regarding theactivities related to the full operation of SCSTAC.

4.2 Attend the International Meetings and Sessions

- PTWS Post-event Brief III, Hunga-Tonga-Hunga-Ha'apai Volcanic Eruption and Tsunami
- Perform PACWAVE2022 exercise and SCS regional communication test
- Attend the 32nd session of the IOC Assembly
- Participate in the TSP working group online meeting
- Take active in the ITIC Trainning Program (Hawaii)
- Attend the ICG/PTWS-XXX hosted by Tonga.







5. Further Plans

- Ensures the continuous and stable operation of SCS tsunami warning and mitigation system;
- Continues to SCSTAC Communication Test and tsunami warning drill;
- Continues to provide opportunities for in-person education, outreach and training activities in the region;
- Conducts an online Training Workshop on Tsunami Warning Technology and Platforms in the South China Sea region hosted by China.





11th Session (online) of the ICG/PTWS Regional Working Group on Tsunami Warning and Mitigation System in the South China Sea Region (ICG/PTWS WG-SCS), Guangzhou, China, 25–27 September 2023

Thank You

Zhiguo Xu

South China Sea Tsunami Advisory Center, UNESCO/IOC