

First DBCP Mediterranean Training Workshop on Ocean Observations and Data Applications

Overall Copernicus Marine In Situ data and information services

Drouineau Ludovic



Copernicus



OCEAN



- Copernicus is a European system for monitoring the Earth.
- Full, Free and open access to data
- Copernicus Marine Service products and services are meant to serve all marine applications: Marine resources, Maritime safety, Coastal and Marine Environment, Seasonal Forecast & Climate.



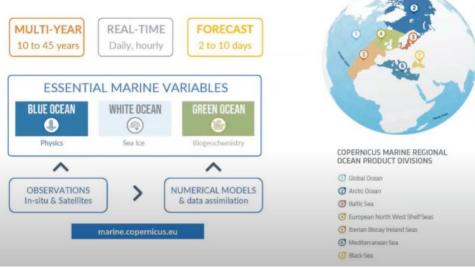


Copernicus Marine Service

Bearch Bearch Cody the whole selected time range Cody the whole selected time r			Copernicus Marine Service	â Home ₿ Sea	rch 🗅 Access Data 🔀 Us	er Corner 🛛 Contact Us	<u>https:</u> 171 o
Beach Beach Cody the whole selected time range Cody the whole selected time ran	General catalogue ICE Service	i					1/10
	Search Q			To 2022-11-08	emeters 👻	Protocols	
Calculation	Only the whole selected time range	Only with depth level					
Characterization Control Control Statute Control Control Statute Control Control Statute Cont							
Gibel Cosar 1/12 Physics Analysia Aff Guide Cosar Ministry Physics A				Full catalogu	Ocean Monitoring Indicator catalogue		
Glabil Ocean TJY: Physick Analysia And Proceeding Section 2010 Glabil Ocean Waves Analysia And Proceeding Section 2010 Glabil Ocean Single Control Contro				There is 171 ocean pr		eria	
Glabil Ocean TJY: Physick Analysia And Proceeding Section 2010 Glabil Ocean Waves Analysia And Proceeding Section 2010 Glabil Ocean Single Control Contro							
Columner	•	10 🚬 🙀	(D) (L) (D)	() () () () () () () () () ()			8
Columner	AAA		- mar		1 1 2 10	MANN -	
Columner							MULT
Forecast Updated Daily Forecast And Forecast CodeAl, working Updated Daily Read/byte: Updated Daily Read/byte: Updated Daily 1004AU, working Updated Daily Read/byte: Updated Daily Updated Daily Read/byte: Updated Daily Updated Daily Updated Daily Updated Daily Read/byte: Updated Daily Updated D		and a second			GLO	aus transferrer	
Teamser/ESENSIVO/HALD/SC/ST/SV/O 20HH/MMT/MGR/SD/O/W/SPI/SV/2 Oxt, RMC 02/NO3/O4/SPE/SV22 RM/P Teamser/ESENSIV/ALD SC ST/SV/O TS/SVSC/ST/S Team To Team Team Team Team Teamser/ESENSIV/ALD SC ST/SV/O TS/SVSC/ST/S Team Team Team Team Team Team Teamser/ESENSIV/ALD SC ST/SV/O TS/SVSC/ST/S 2019/01/01 Present 2019/05/04 Present 2019/05/04 Present 10219/05/04 Pr	Forecast Updated Dally	Forecast	A	nd Forecast		Reanalysis - Low I	Re
2019-01-01 Present 2019-05-04 Present 1993-01-01 1993-01-01 0.083 regree 0.083 regree 0.083 regree 0.083 regree 0.083 regree 1 regree 1 regree Mode saminition	T bottom T S SSH UV UV MLD SIC SIT SIU	SWH MWT VMDR VSDX	Y WW 5W1 5W2 () C	HL PHYC 02 NO3 PO4 SI FE SPC02 PH PP	T bottomT \$ 55H UV MLD SIC SIT	SIUV () TSUV SIC SIT ()	
Mode spiniston Mode spiniston Mode spiniston 0 0 0 0 0 0 0 0 0 0 0 0 0 0 0 0 0 0 0							
••••• •••••							
		•					

https://resources.marine.copernicus.eu/products

171 ocean products

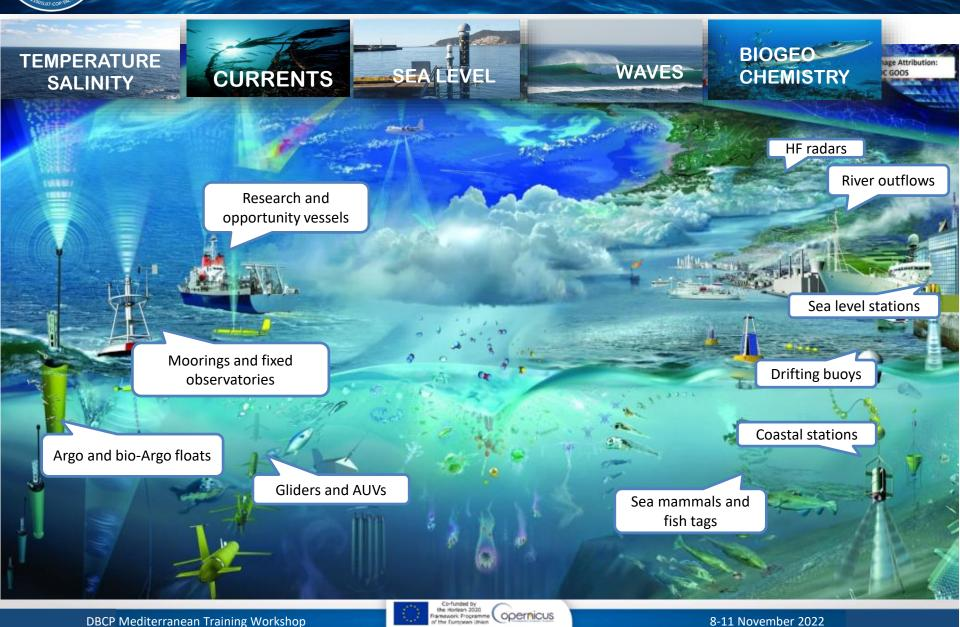


 In Situ TAC doesn't deploy any observing system and relies on data, exclusively funded by other sources



A multi-platform approach is essential

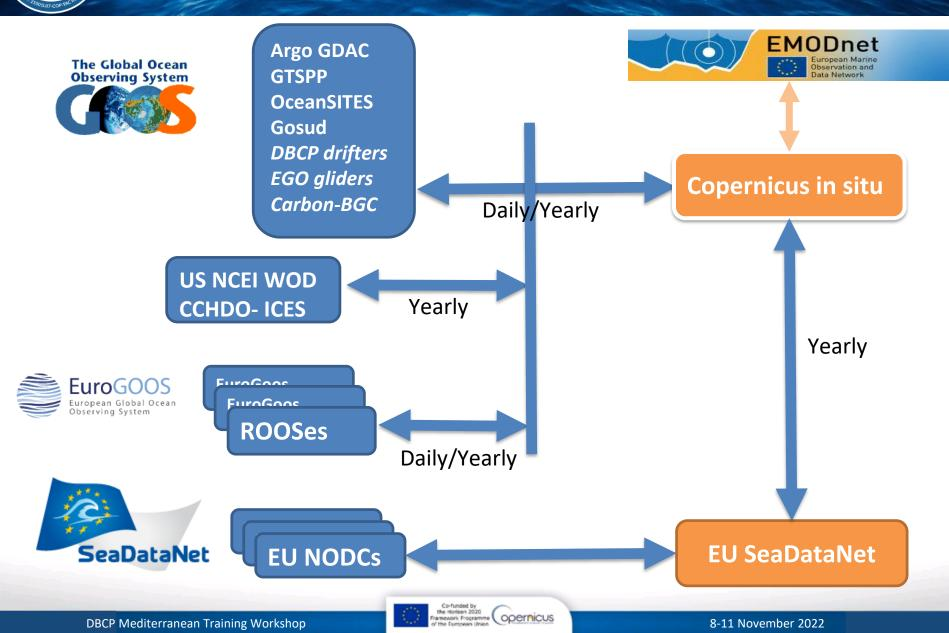
IN-SITU OCEAN TAC



Interfaces with outside data systems

IN-SITU OCEAN TAC

opernicus (MIECARC





How are we organised

Management & NRT Operations in 7 Regions

Global: Ifremer / France Arctic Ocean: IMR / Norway Baltic Sea: SMHI / Sweden North West Shelves: BSH / Germany Iberia-Biscay-Ireland: PdE - Nologin / Spain Mediterranean Sea: HCMR / Greece Black Sea: IOBAS / Bulgaria

Multi Year

T & S: OceanScope Current (UV): CLS-AZTI-Ifremer-CNR-SOCIB Waves: PdE-Nologin BGC: IMR-Pokapok-HCMR-SYKE Sea level: PdE-Nologin Carbon: UiB OSR/OMI: SOCIB-Pokapok

Cross Cutting

Product Quality: CLS-Pokapok BGC assimilation: Ifremer-Pokapok Technical WG: Ifremer-PdE Communication: SOCIB

System Evolution

REP sea level: PdE-Nologin Web & PQ Dash: SOCIB-PdE-HCMR-Ifremer MinMax develop.: Pokapok BGC enhancement: IMR-Pokapok-UiB UV enhancement: CLS-AZTI-CNR-Ifremer-SOCIB

Copernicus Marine Service Catalogue

opernicus

• NRT – Near Real Time – products

- 7 regional multiparameter (continuously)
- Global temp&sal OA/ISAS gridded (monthly)
- Global currents (daily)

• Global REProcessed products (twice a year)

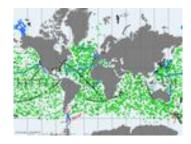
- Temp&sal: CORA
- Temp&sal OA/ISAS gridded
- Currents
- Waves

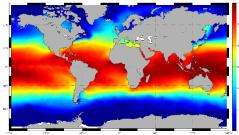
OCEAN

- BGC: Oxygen, Chlorophyll, Nutrients, Carbon
- Sea Level (2022)

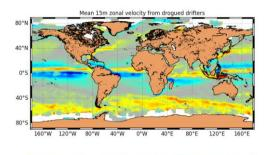
• OMI – Ocean Monitoring Indicators (yearly)

- Extreme events in Baltic, NWS, IBI & Med





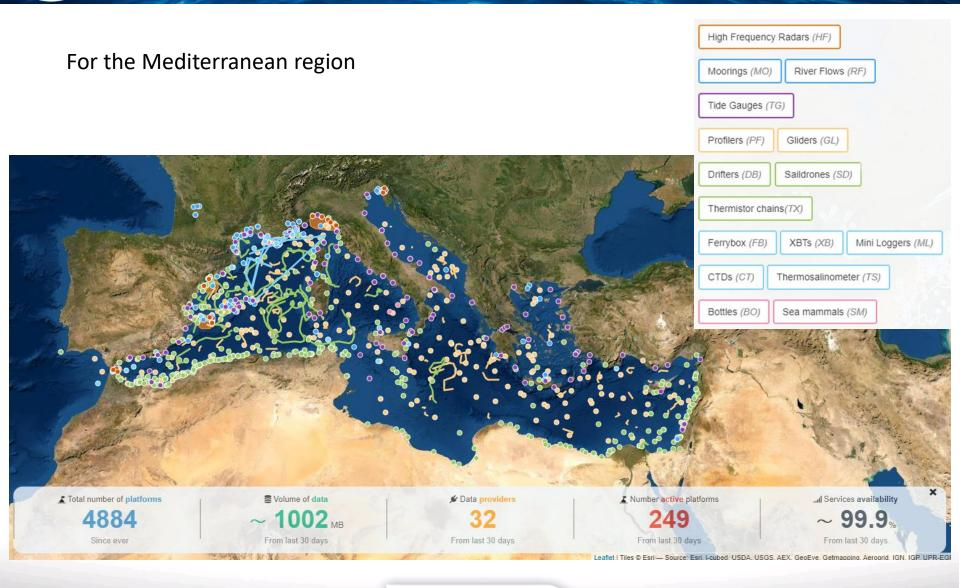
Surface temp. from CORA and ISAS



-0.3 -0.2 -0.1 0.0

0.1 0.2 0.3

What we have



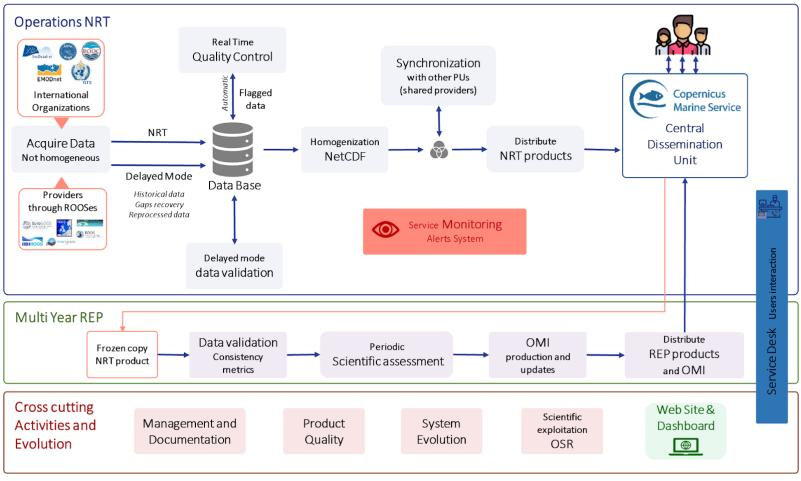
IN-SITU OCEAN TAC

Opernicus (Milicano





CMEMS In Situ TAC functions



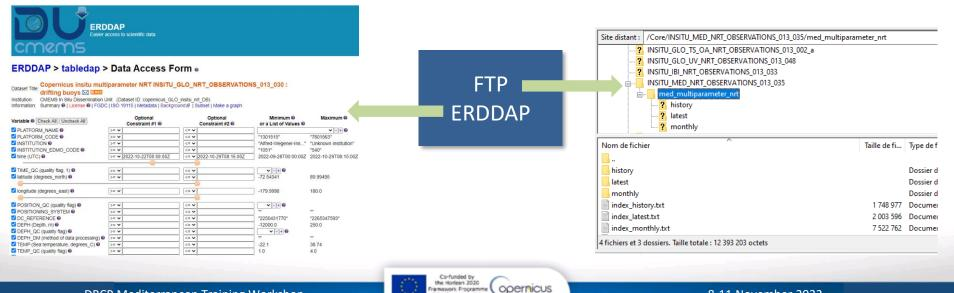
Co-funded by the Horizon 2020

nework Programme

opernicus

How to download the data

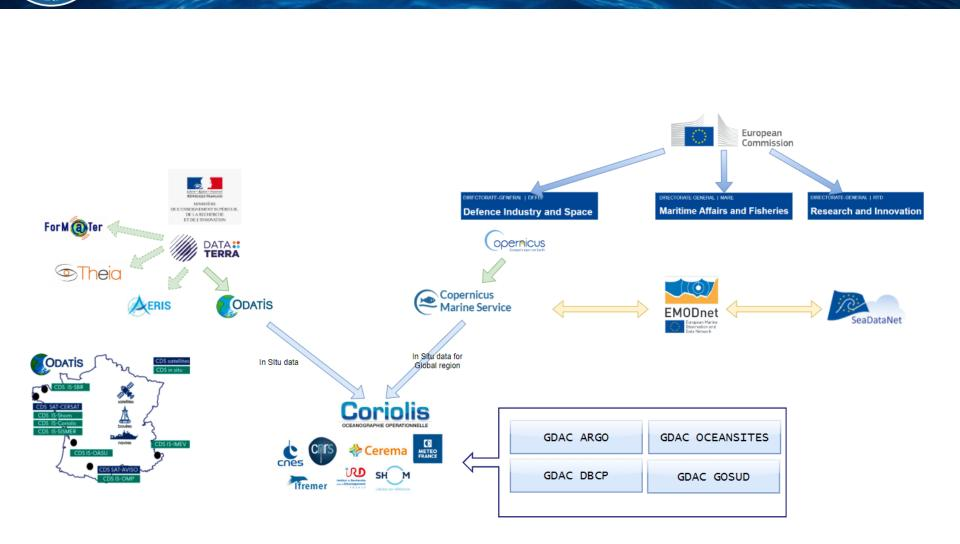
- Data in Mediterranean sea:
 - INSITU_MED_PHYBGCWAV_DISCRETE_MYNRT_013_035
 - cmems_obs-ins_med_phybgcwav_mynrt_na_irr
 - History => all the data from a platform organised by platform type
 - Monthly => the last 5 years organised by months
 - Latest => the last 31 days



8-11 November 2022

IN-SITU OCEAN TAC

opernicus milicare



Co-funded by the Horizon 2020

mework Programme

opernicus

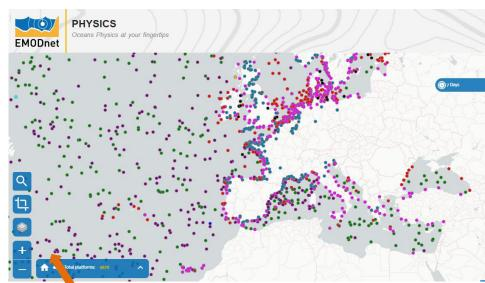
Different projects linked together

IN-SITU OCEAN TAC



Different In Situ portals





 5
 10
 30
 1
 10
 It
 ALL

 9
 9
 1
 10
 It
 ALL

 9
 1
 1
 10
 It
 ALL

 *
 Everywhere
 +
 +
 +

Data type

Ar	nimal born	e	
🗌 C1	ГD		

Sea level parameters

Reset

 Water surface height above a specif...
 514

 River flow parameters
 River flow rate

 River flow rate
 249

 ...
 28 662 data selected

Export



https://map.emodnet-physics.eu/ http://www.marineinsitu.eu/dashboard/ https://dataselection.coriolis.eu.org/

DBCP Mediterranean Training Workshop

Co-funded by the Horizen 2020 Framework Programme of the European Union

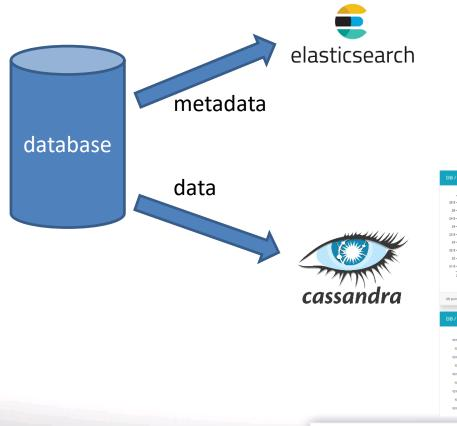
8-11 November 2022

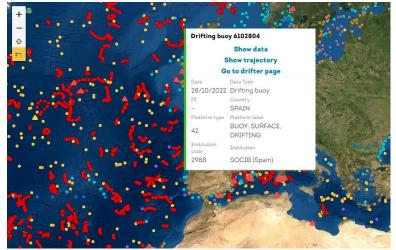
A CONTRACTOR OF CONTRACTOR OF

Big data technologies

torizon 202

Coriolis : <u>https://dataselection.coriolis.eu.org/</u> Fast access to 30 millions of metadata and more and more data





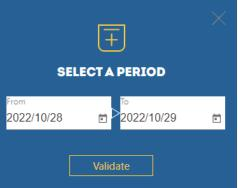


8-11 November 2022

Advanced In Situ Data Portal

- https://dataselection.coriolis.eu.org
- Define an area / Define a time range





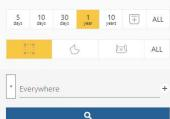
OCEAN





1 year - All parameters – all platforms

Coriolis OPERATIONAL OCEANOGRAPHY



Data type

CTD
Drifting buoy
Fixed platform
Glider
Glider

4

5

5

2

3

Sea level parameters

Residual sea level (observed - predi...
 Water surface height above a specif...

River flow parameters

River flow rate

Wave parameters

Average height highest 1/10 wave (... 1
Average height highest 1/3 wave (H... 6
Average period highest 1/3 wave (T... 5

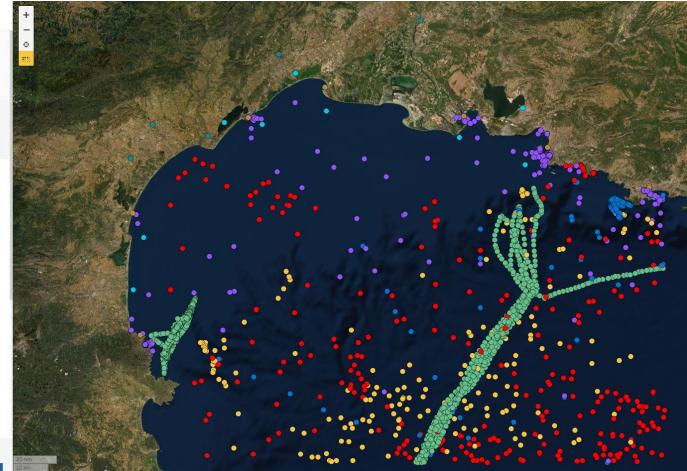
Maximum zero crossing wave heigh...

Atmosphere parameters

Reset

3-hourly precipitation rate (liquid w...
 Air temperature in dry bulb

3815 data selected

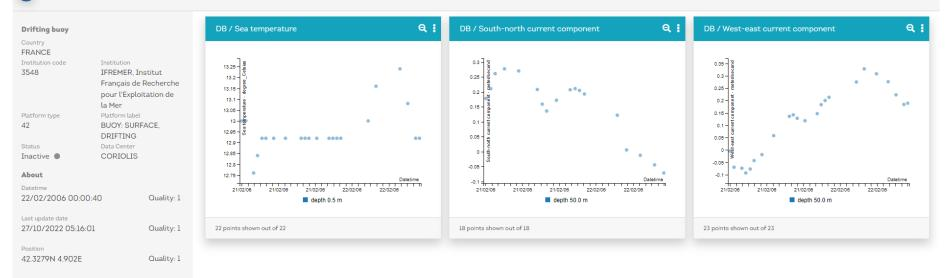


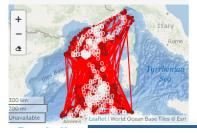
Export



Visualise data

Drifting buoy 62698 - 22/02/2006 00:00:40 ●



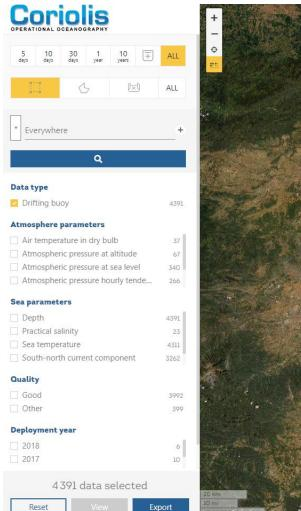


IN-SITU OCEAN TAC

Coerricus medication



Download all drifting buoys data in this area



IN-SITU OCEAN TAC

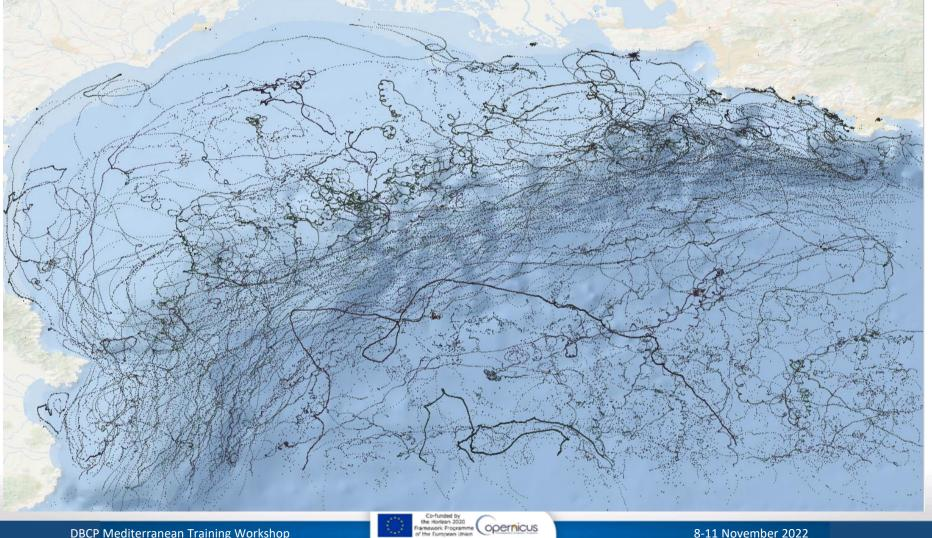
	4391 p	Dlatform(s) selected	×	Export N CSV	NETCDF
	Data mode	Options			
	Delayed-Mode, Real-Time, Real-time adjuste	d	~		
	Simplified Expert				
Contraction of the	Data quality code		Ţ		10 m
	Parameter code				
	Parameter code		-		
					3.28
				0.000000	
			2 8 5 5 6 8		
	1 2 1 1 1 1 1 1 1 1 1 1 1 1 1 1 1 1 1 1	2000			
	1.00				
	00000				
	2.20 Co 2.00	1 4 6 6 6 6 8 9			
	(3~ 700 Solo	· · · · · · · · · · · · · · · ·	· · · · · · · · · · · · · · · · · · ·	1	² 22 46 3 5 2 8 2



How long does it take ?


6h30 to retrieve all drifting buoys data in this area from Coriolis database :

142 837 positions. Data from 2005 -> 2022



OCEA

+ MEDSEA_ANALYSISFORECAST_PHY_006_013



OCEAN

TAC




8-11 November 2022



- Data portal will benefits from big data technologies
- One portal for In Situ + Satellites observation + Models
- virtual research environment (VRE)







SYKE