MALTA Tsunami Warning Chain and SOPs

Department of Geosciences, University of Malta Civil Protection Department, Malta

IOC-UNESCO EU DG-ECHO CoastWAVE Project Workshop
Ispra, 5 – 6 October 2022



State of tsunami warning in Malta

- Civil Protection Department of Malta (CPD) are the responsible emergency management and response entity.
- There is no national Tsunami Warning Centre that operates 24 hour and no national-scale tsunami protocol.
- Seismic Monitoring Group, Department of Geosciences, University of Malta: academic/research group operating Malta Seismic Network and tsunami monitoring software (SeisComP/TOAST by Gempa)
- CPD are subscribed to the regional Tsunami Service Provider in Rome (CAT-INGV)
- UM act in an advisory role to CPD
- Discussions still ongoing on the best way forward to set up national warning system and SOP's

The Last Mile Project, Malta

-led by JRC, Ispra, supported by DG-ECHO

- First national exercise in developing the capabilities of the local authorities and organisations to identify and respond to a tsunami emergency
- First opportunity to draw up a tsunami warning protocol and SOP
- Evacuation exercise 5th November 2021, in Marsaxlokk village
- Alerting devices by JRC installed and tested with success (digital panels with sirens, long-range siren, IDSL's, accelerometers)
- Evacuation plans based on scenario tsunami modelling by UM
- Communication channels between TSP, CPD, UM tested.
- CPD fully on board opportunity to develop, test and evaluate new SOPs which will be developed into national SOPs.
- Comprehensive communication and participation network of other stakeholders and emergency responders established.

TSUNAMI EMERGENCY PROTOCOL FOR MARSAXLOKK, MALTA

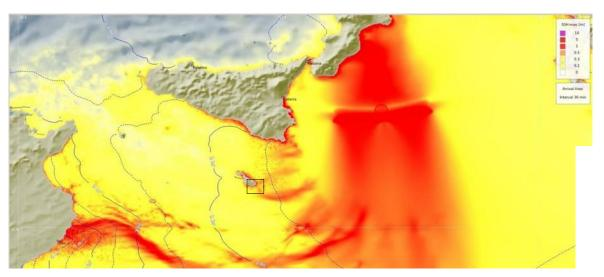
Version 1.0



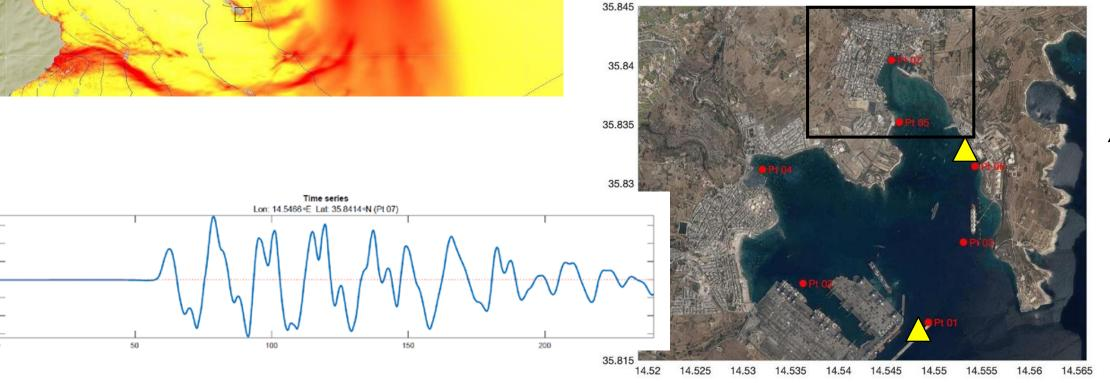


Date: October 2021

Tsunami simulation — M7.9 earthquake in the Ionian Sea



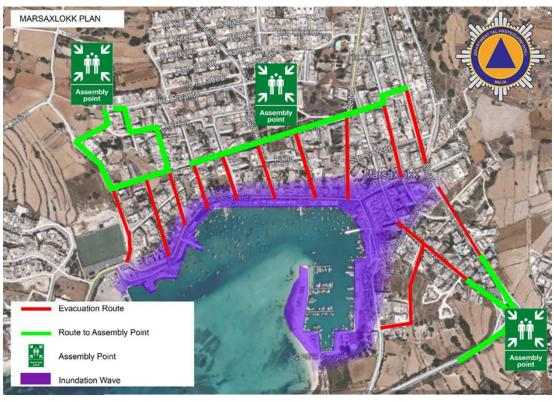
The threat to Malta is generally from a far-field event, with travel times > 45 min.





Seasurface simulation point





Evacuation plans were drawn up on the basis of inundation simulations for worst-case scenario, using HySea codes

Sign	Text	Number
	Tsunami Hazard Zone	8
★	Evacuation Route	11
7 TT K	Assembly Area	3

Time (UTC)	Time (Local Time)	Elapsed Time	Event	Who	What	Notes	Tsunami Alert Device, TAD-PAGE 1	Tsunami Alert Device, TAD-PAGE 2	Tsunami Alert Device, TAD-PAGE 3	Tsunami Alert Device, TAD-PAGE 4	SIREN	VOICE MESSAGE in TAD
09:00	10:00	00:00	Earthquake		CPD National Focal Point							
09:07	10:07	00:07	1 st TSP message WATCH	CPD CPD	Informs all Local bodies and issue an alert	h						
				CPD	Calls Univ. Malta to better understand the situation							
				Univ. Malta	checks EQ parameters and TOAST system							
9:08	10:08	0:08	GDACS Orange Alert	GDACS	https://www.gdacs.or g/report.aspx?eventid =1256377&eventtype =EQ	GDACS expects arrival in Marsaxlokk at 10:10, 0.3 m (Birzebugga)						
9:22	10:22	0:22		CPD								
9:25	10:25	0:25	2nd message (Tsunami WATCH ONGOING message): tsunami waves detected in Sicily, Messina - 1.8m, Portopalo - 0.6m	СРО	Receives email from INGV AND launches Alert on TADs	CIVIL PROTECTION DEPARTMENT HAS ISSUED A TSUNAMI WARNING. DANGER OF COASTAL FLOODING. MOVE TO HIGHER GROUND NOW. KEEP AWAY FROM THE COAST UNTIL CPD SAYS IT IS SAFE TO RETURN. Earthquake of Magnitude 7.9/in Sicily. A TSUNAMI has been generated/confirmed by level gauges.	Message 002 – TSP ¹ alert: ** EXERCISE** TSUNAMI CONFIRMED WAVE EXPECTED IN 30 MIN	** EXERCISE** MOVE TO HIGH			YES	YES
			(CPD	Activate local emergency management system							
10:10	11:33	1:33		CPD	receive email from							
9:57	10:57	0:57	Wave arrives in Portomaso AND at the first IDSL in Marsaxlokk	o _D	Call Portomaso Port Authority to ask if waves are seen							

9:59	10:59	0:59	Wave arrives at the second IDSLs in Marsaxlokk	ALERT	TAD Panel Activated, Siren activated	TSUNAMI Detected /in Marsaxlokk now! Wave arrives/in 2-3 minutes!! Go to High Ground or inland/TSUNAMI **	Message 004 – tsunami in Marsaxlokk: ** EXERCISE** TSUNAMI DETECTED IN MARSAXLOKK	** EXERCISE** WAVE ARRIVES IN 2-3 MIN	** EXERCISE** MOVE QUICKLY TO HIGH GROUND OR INLAND	** EXERCISE** EVACUATE THIS AREA!!	YES	YES
10:33	11:33	1:33	3rd Message (Tsunami WATCH ONGOING message): update Level, 2.2 Messina, 1.2 Portopalo				Message 003 – waves ongoing: ** EXERCISE** TSUNAMI IS ONGOING. REMAIN IN HIGH GROUND					
10:50	11:50		Final Message (End of tsunami WATCH)	CPD	Receives "End of tsunami WATCH" from INGV		Message 006 – TSP end of tsunami waves ** EXERCISE** NO MORE TSUNAMI WAVE IS EXPECTED	** EXERCISE** YOU CAN GO BACK TO YOUR ACTIVITIES			NO	NO
11:00	12:00	2:00	End of Exercise (even if this is not the case in a real life)	CPD	Declares the END OF EXERCISE		Message 007 – exercise final message:					NO

TSUNAMI WARNING

Sorveglianza Sismica Sala di Roma <sorvsism@ingv.it>

Fri, 5 Nov 2021, 10:25

to croom.cpd, fredrick.sammut, alessandro.annunziato, me, martin-paul.aquilina, civilprotection

****** TEST TEST TEST TEST******

TSUNAMI MESSAGE NUMBER 002 NEAM INGV IT-NTWC TSUNAMI SERVICE PROVIDER ISSUED AT 0925Z 05 NOV 2021

... TSUNAMI WATCH ONGOING ...
THIS ALERT APPLIES TO ALBANIA ... ALGERIA ... BOSNIA_HERZEGOVINA ...
CROATIA ... CYPRUS ... EGYPT ... FRANCE ... GREECE ... ISRAEL ...
ITALY ... LEBANON ... LIBYA ... MALTA ... MONACO ... MONTENEGRO ...
MOROCCO ... SLOVENIA ... SPAIN ... SYRIA ... TUNISIA ... TURKEY ...
UK

THIS ALERT IS ADDRESSED TO ALL COUNTRIES AND INSTITUTIONS SUBSCRIBED TO THE SERVICES OF INGV TSP IN ITS MONITORING AREA

THIS MESSAGE IS ISSUED AS ADVICE TO GOVERNMENT AGENCIES. ONLY NATIONAL AND LOCAL GOVERNMENT AGENCIES HAVE THE AUTHORITY TO MAKE DECISIONS REGARDING THE OFFICIAL STATE OF ALERT IN THEIR AREA AND ANY ACTIONS TO BE TAKEN IN RESPONSE.

AN EARTHQUAKE HAS OCCURRED WITH THESE PRELIMINARY PARAMETERS
ORIGIN TIME - 0900Z 05 NOV 2021
COORDINATES - 37.12 NORTH 16.95 EAST
DEPTH - 10 KM
LOCATION - IONIAN_SEA
MAGNITUDE - 7.9

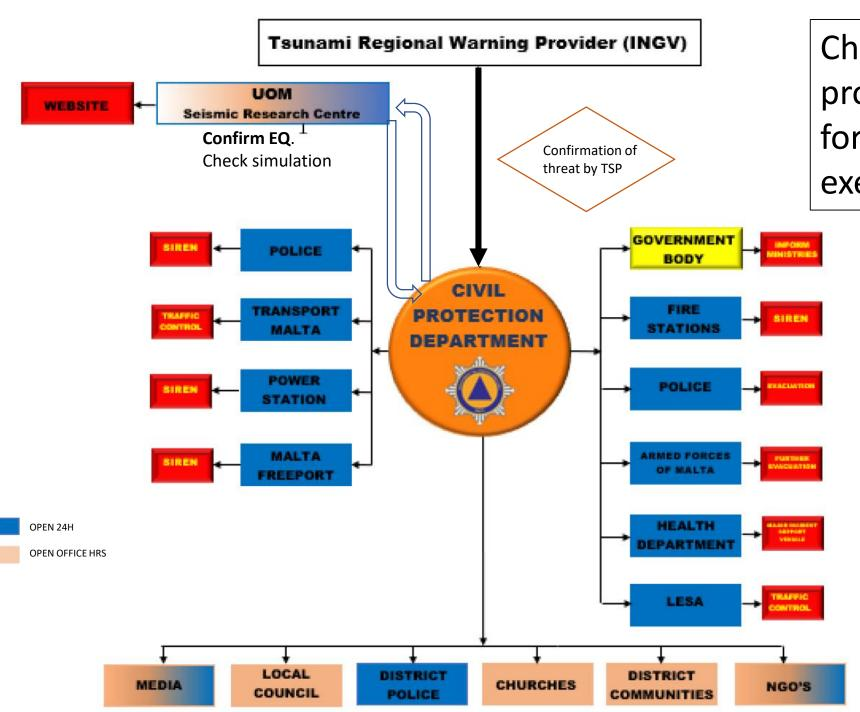
ALERT LEVEL IS ASSIGNED ACCORDING TO THE ABOVE ESTIMATIONS OF EARTHQUAKE PARAMETERS AND BASED ON ICG/NEAMTWS DECISION MATRIX

EVALUATION OF TSUNAMI WATCH

AUTHORITIES

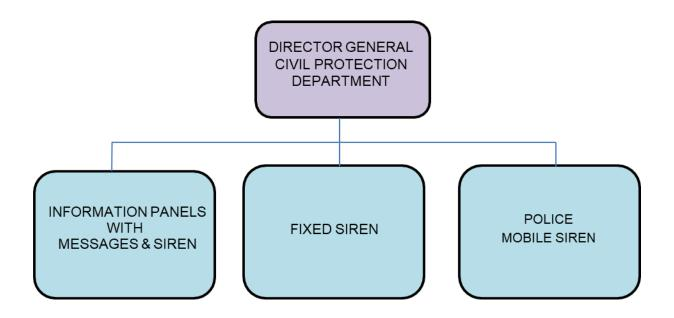
SEA LEVEL READINGS INDICATE A TSUNAMI WAS GENERATED.

THIS TSUNAMI CAN STRIKE COASTLINES WITH A WAVE HEIGHT GREATHER THAN 0.5M AND/OR CAUSE A TSUNAMI RUN-UP GREATER THAN 1M. THIS CENTER WILL CONTINUE TO MONITOR SEA LEVEL GAUGES NEAREST THE REGION AND REPORT IF ANY ADDITIONAL TSUNAMI WAVE ACTIVITY IS OBSERVED.



Chain of command proposed and tested for <u>TLM Marsaxlokk</u> exercise

Alert sirens activation by CPD



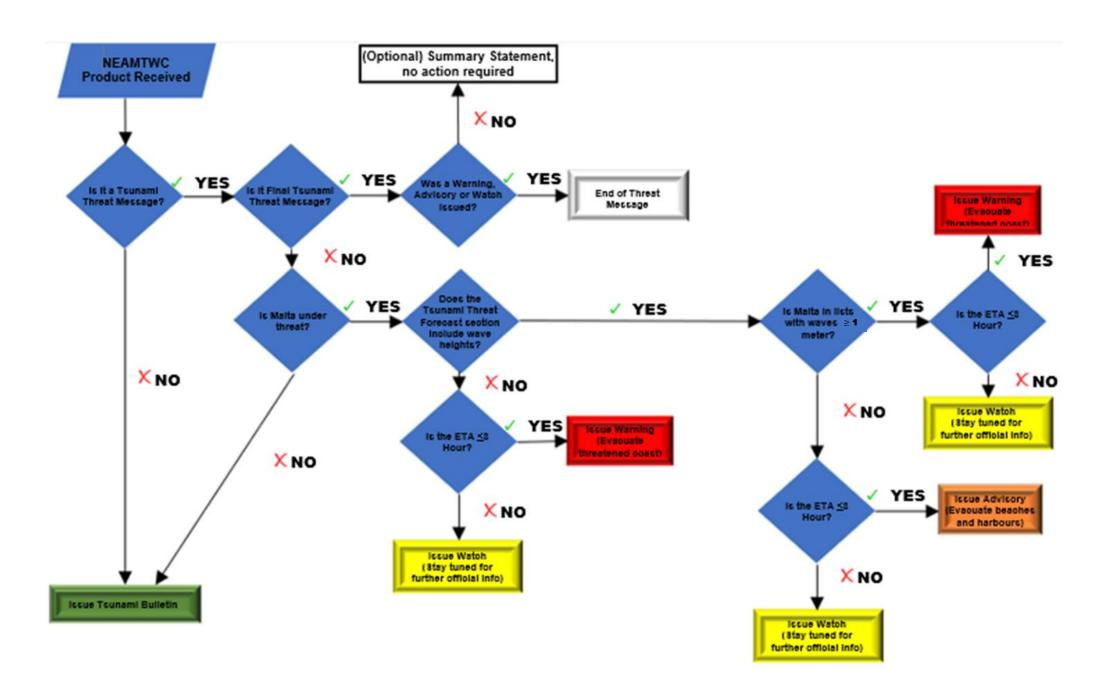






The Evacuation Exercise





THANK YOU

pauline.galea@um.edu.mt

fredrick.sammut@gov.mt

Acknowledgement: We are grateful to Edanya Group, University of Malaga, for access to the use of HySea software